Testing Reliability and Construct Validity of Inkind WTP Responses in Contingent Valuation

Sonia Akter^{a*}, Roy Brouwer^b, Saria Chowdhury^c and Salina Aziz^d

- a. Crawford School of Economics and Government, The Australian National University, Canberra, ACT 2601, Australia, E-mail: <u>sonia.akter@anu.edu.au</u>
- b. Institute for Environmental Studies (IVM), Vrije Universiteit, The Netherlands.
- c. Department of Economics, BRAC University, Dhaka, Bangladesh.
- d. Department of Economics, North South University, Dhaka, Bangladesh.

Abstract

The aims of the study presented in this paper are to test the reliability and construct validity of inkind willingness to pay (WTP) responses obtained through a contingent valuation survey from a case study in Bangladesh. In a wide scale household survey in the north eastern wetland basin of Bangladesh, agricultural farmers, who refused to pay a risk premium in cash to buy a hypothetical flood insurance scheme due to income constraints, were asked to pay a premium in-kind. 23 per cent of the total sample agreed to buy flood insurance by paying the risk premium in the form of a proportion of their seasonal crop. Farmers' stated WTP varies from two kg of rice crops per year per household to 150 kg with an average WTP 37 kg of rice crops per year which is 0.11 per cent the average yearly household crop production. Results of the estimated regression model demonstrate both reliability and construct validity of in-kind WTP responses. The study concludes that incorporating in-kind WTP in CV studies in semi-subsistence economies can yield reliable and valid estimates.

PREM Working Paper:	07/07
Keywords:	Contingent valuation, in-kind WTP, reliability, construct valid- ity, crop, insurance, Bangladesh
Date:	December 2007

Table of Content

- 1. Introduction
- 2. Reliability and Construct Validity of Contingent Valuation Responses
- 3. Description of the Survey
 - 3.1. Case Study Area
 - 3.2. Survey Set-up and Questionnaire Design
- 4. General Sample Characteristics
- 5. Results
 - 5.1. Basic Willingness to Pay Results
 - 5.2. Comparison of Monetary and Non-monetary WTP Values
 - 5.3. Test of Validity of Stated in-kind Payment Amounts

6. Conclusion

Acknowledgements

The work presented in this paper is part of the Poverty Reduction and Environmental Management (PREM) program in Bangladesh funded by the Dutch Ministry of Foreign Affairs. We gratefully acknowledge the heartiest cooperation of the following organizations at various stages of this research: Bangladesh Water Development Board (BWDB), Climate Change Cell (CCC) at Department of Environment (DOE), Flood Forecasting and Warning Center in Bangladesh (FFWC), Water Resource Planning Organization (WARPO) and Geographic Information System (GIS) cell in Local Government Engineering Department. We, furthermore, would like to thank Professor Jeff Bennett and Professor Quentin Grafton for their valuable comments on the paper.

Poverty Reduction and Environmental Management (PREM)

PREM aims to deepen and broaden the exposure of economic researchers and policy advisors in developing countries to the theory and methods of natural resource management and environmental economics. It is envisaged that this will encourage effective policy change in developing countries with the joint goals of poverty reduction and sustainable environmental management.

This Working Paper Series provides information about the scientific findings of the PREM projects. All publications of the PREM programme, such as working papers, press releases and policy briefs are available on the website: www.prem-online.org



Institute for Environmental Studies Vrije Universiteit De Boelelaan 1087 1081 HV AMSTERDAM The Netherlands Tel. +31 (0)20-5989 555 Fax. +31 (0)20-5989 553 E-mail: prem@ivm.vu.nl

1. Introduction

Contingent valuation method (CVM) has been applied as an effective valuation technique in many developing countries to address a wide variety of issues such as water quality improvements and sanitation (Whittington et al. 1990, Aguilar & Sterner 1995, Griffin et al. 1995, Wasike & Hanley 1998), valuing forestry (Lynam, Campbell, & Vermeulen 1994, Shyamsundar & Kramer 1996, Mekonnen 2000, Köhlin 2001), flood risk exposure (Brouwer et al. 2006), wetland conservation (Emarton 1998) and groundwater contamination (Ahmad et al. 2004). One of the underlying assumptions of CVM is that people are willing and able to report a monetary valuation of their preferences for a given good or service. However, in semi-subsistence economy where people are less involved in market transactions and hence, are not used to paying in-cash for goods and services, application of CVM with monetary bid amounts may create a downward bias in estimated WTP by generating a high number of zero bidders. Cash payment based contingent valuation, as a result, may be an inappropriate valuation technique in underdeveloped semi subsistence rural economies.

In view of the high number of zero bidders in CV studies in developing economies, the idea of 'combined use of a monetary and non-monetary measure of WTP' has gained significant attention in recent times. Evidence exists in CV literature where valuation exercises have been carried out based on completely non-monetary or a combination of both monetary and non-monetary payment options. Emarton (1988, p.11) used a tailored version of CVM called 'Participatory Valuation' technique in valuing wetlands in eastern Africa where respondents are asked to value environmental products in terms of other locally important products or categories. Shyamsundar & Kramer (1996) used rice crop based contingent valuation method to measure the utility loss of forest users as a result of a land use restriction in Africa. A couple of other studies (Mekonnen 2000, p.296, Maharana, Rai & Sharma 2000, 335, Köhlin 2001, p.252, Fonta & Ichoku 2005, p.119, Brouwer et al. 2006, p.9) have applied a combination of monetary and non-monetary payment options in CV studies. Some of these studies failed to provide strong evidence of in-kind payment preference by respondents (Mekonnen 2000, p.296) whereas others have achieved significant efficiency in estimating benefits accrued by the local community from environmental management and resource use (Maharana, Rai & Sharma 2000, 335, Köhlin 2001, p.252,). Some of these studies used in-kind payment options as a tool to identify strategic biases inherent to public good valuation (Fonta & Ichoku 2005, p.119, Brouwer et al. 2006, p.9).

In the context of the increasing amount of practice in incorporating in-kind payment mode in the CV method, concerns have been growing over the reliability of such unconventional measures. For credibility and acceptability of valuation studies that are based on a combination of cash and in-kind WTP, it is necessary to examine whether or not inkind WTP values can be explained by economic theory. Although a number of CV studies have the combined in-kind WTP option as a payment mode to improve the efficiency of valuation exercise and/or to address the issue of strategic behaviour, such an explicit testing of reliability and construct validity of in-kind WTP is currently lacking. Hoping to fill in the knowledge gap in literature, the current study aims to test the reliability and construct validity of in-kind WTP responses collected from a semi-subsistence underdeveloped village in Bangladesh.

In a large-scale household survey carried out at the end of 2006, 600 agricultural farmers in the Northeastern haor (wetland) basin of Bangladesh are asked for their preferences for a crop insurance scheme using double bounded contingent valuation (DB CV) method. Respondents who rejected monetary bid amounts because of limited financial income are subsequently asked in a follow-up question for their preferences to pay inkind by giving up part of their harvest. The study results show an overwhelmingly high positive response to an in-kind payment option. More than two thirds of the respondents who rejected the monetary bid amount offered in the form of DB CV format, agreed to a pay risk premium in-kind. Respondents who agreed to pay in-kind are furthermore asked to indicate their maximum WTP in-kind in the form of an open ended WTP question. A multivariate linear regression model is estimated to check the reliability and construct validity of in-kind WTP responses. The R^2 value in the estimated regression model successfully obtains the prescribed threshold value of 0.15 (Mitchell & Carson 1989). Furthermore, the explanatory variables included in the regression model have theoretically expected signs although some of the regression coefficients values are not statistically significant.

The remainder of this paper is organised as follows. Section two discusses the theoretical issues of 'reliability' and 'construct validity'. The third section gives a description of the case study area followed by the methodology, including a description of the general survey and sample characteristics in Section four. Output from the regression analysis and other test results are presented in Section five followed by the conclusions and recommendations from the study in Section six.

2. Reliability and Construct Validity of Contingent Valuation Responses

Contingent valuation (CV) method is one of the most popular survey-based non market valuation techniques. It is commonly used for estimating monetary values of environmental goods and services that are not bought and sold in the marketplace (Mitchell & Carson 1989, Arrow et al. 1993, Bateman et al. 1999). In a conventional CV survey, households are directly asked to estimate their WTP in monetary terms for a good or service in a hypothetical situation. Due to the hypothetical nature of the study, the method is prone to numerous different biases. As a result, testing accuracy of survey responses is an important component of CV analysis.

Reliability and validity are two important criteria for testing the accuracy of CV responses (Smith 1993, Freeman 1993, Arrow et al. 1993). Reliability is an indicator that refers to how stable and reproducible the measure is. In other words, reliability of a CV survey can be explained in terms of consistency (Kealy et al. 1990) or the absence of contradiction in responses. Test of such reliability is often based on the magnitude of explanatory power of the regression model used in the study. CV responses are considered reliable if a higher proportion of the variation in stated WTP can be explained by the variation in theoretically expected explanatory variables. According to Mitchell & Carson (1989), the simplest way of testing reliability of WTP values is to obtain a respectable R^2 value (R^2 >0.15) while regressing theoretically predicted independent variables against the response variable.

Validity of CV responses can be defined in terms of the 'the degree to which the CVM evaluation correctly indicates the true value of the asset under investigation' (Bateman & Turner 1992, p.37). Validity can be of two different types: convergent validity and construct validity. Convergent validity generally refers to the stability of WTP values over time. A test of convergent validity generally requires repeated surveys over two different time period. Construct validity, on the other hand, is related with the extent to which economic theory explains empirical behaviour/choice. More specifically, construct validity refers to how well the signs and value of the explanatory variables fits in to the theoretical expectation on which the model is based. Regression results demonstrate strong evidence of construct validity if the coefficients of the explanatory variables have theo-

retically expected signs and statistically significant values (Mitchell & Carson 1989).

Theoretically, household's WTP for a reduction in risk exposure would depend on the realised level of risk, the individual's disutility from risk exposure level and ability to pay (Brouwer et al. 2006). The realised level of risk is a function of exogenous risk and self-protection activities. The theoretical model of risk and WTP can be written in the following form:

$$WTP_i = f(Y_i, S_i, R(X_i, P_i))$$
(1)

Where, WTP_i refers to the amount of money or goods a household is willing to pay for risk reduction/sharing, Yi denotes household income, S_i stands for individual's disutility from risk exposure, Ri is the risk exposure level which is determined through the exogenous risk factors (X_i) and the self-protection measure (P_i) if any.

The statistical model of this study is based on the assumption that the theoretical construct of WTP for risk reduction remains the same whether elicited in monetary or nonmonetary terms. The current case study involves farmers' preferences to buy flood (crop) insurance to avoid the possible flood (crop) damage risk in the future. Amounts of goods (in-kind WTP) farmers would agree to trade off to reduce (share) the crop damage risk as a result of flooding is expected to be explained by several factors. First, WTP to reduce crop damage risk is expected to vary with the flood risk exposure level of each farmer. Three different indicators are used in this study to measure exogenous risk exposure level: (i) distance of farm land from the main river, (ii) height of the farm land and (iii) flood return period. Second, WTP is expected to be explained by farmers' levels of preparedness to cope with damage (implicit insurance scheme). Diversification of income sources is a well documented ex ante risk coping strategy in rural areas (Adger 1999, Brouwer et al. 2007). Hence, 'sources of household income other than agricultural income' is expected to determine in-kind risk premium in the current context. Our hypothesis is this that the higher the number of income sources other than agricultural income, lower is the risk exposure level (higher risk coping capacity) and therefore, lower would be the WTP for risk reduction.

Furthermore, WTP is expected to be explained by the ability to pay. Conventional theory predicts that WTP is a positive function of household income. As a result of semi-subsistence nature of farming in the current case study, monetary income clearly does not reflect farmers' true ability to pay. Therefore, given the current context, it is more reasonable to expect that variation in WTP will be better explained by the amount of crop production than monetary income. Crop damage incurred due to flooding is an important indicator for disutility obtained from flood risk. Hence, WTP for flood risk reduction is expected to vary positively with farmers' past experience of crop damage.

Finally, the nature of farming is expected to play important role in determining WTP for flood risk reduction. As farm units in rural areas vary significantly in their degree of commercialization (level of subsistence), levels of risk aversion are expected to vary as well. As a general rule, the more commercial the nature of the farming, the greater will be the potential demand for insurance (FAO 2005). As farming becomes more commercialised, with greater levels of financial investment, farmers are expected to examine the feasibility of using a financial mechanism such as insurance, in order to spread the risk to their financial investment. Empirical data of crop insurance participation behaviour supports the theoretical proposition of positive relationship between degree of commercialization and insurance demand. According to a report of United States Department of Agriculture (USDA), about 30 percent of intermediate farms (farms with annual sales of less than \$250,000) were insured in 2002 whereas almost 42 percent of commercial

farms (those with a minimum of \$250,000 in annual sales) participated in the same crop insurance programme (USDA 2005).

Therefore, based on both the theoretical proposition and empirical evidence, we expect in-kind WTP for risk sharing in agricultural farming will be higher with higher degree of commercialization (lower degree of subsistence) in the farm unit. Although subsistence farming is frequently referred as non-marketed production which is consumed within the household (Todaro 1995), the percentage of the production that can be considered as sign of subsistence when used for self-consumption is arbitrary. Mosher (1970) defines subsistence farmers as those who sell less than 50 per cent of their production. However, in order to avoid any absolute benchmark for defining subsistence agricultural farming in our study, we create a variable 'COMM' which is continuous in nature. The variable 'COMM' refers to the ratio of crop sold in the market to total crop production by individual farm unit and therefore, reflects the degree of commercialization in each farm. The higher the value of 'COMM', the higher is the degree of commercialization and we expect the WTP for crop insurance to be higher.

Hence, the statistical model that will be used for estimation purpose takes the following form:

WTP= f (DISTANCE_R, HEIGHT, R_PERIOD, CROP_PROD, CROP_DAM, COMM, OTHER_INC) (2)

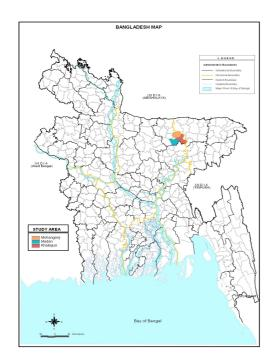
where,

- (i) DISTANCE_R=Distance from the main river in km
- (ii) HEIGHT= Height of the farm land
- (iii) R_PERIOD=Return period of natural disaster (occurrence of flood event once in number of years)
- (iv) CROP_PROD= Total Amount of crop (in metric tonn) produced by the farmer in the previous year
- (v) CROP_DAM= Total Amount of crop (in metric tonn) damage during the last disaster event.
- (vi) COMM=Degree of commercialization (ratio of crop sold in the market to total crop production)
- (vii) OTHER_INC=Sources of income other than agricultural income

3. Description of the Survey

3.1 Case Study Area

Data for the current study were collected from a sub-sample of a wider and extensive rural household survey looking generally at the potential for setting up a catastrophe insurance market in different natural calamity prone areas in Bangladesh. Study sites for the original study were selected based on information collected through a series of key informant interviews with the Director of Flood Forecasting and Warning Center in Bangladesh Water Development Board, officials at the Climate Change Cell in the Department of Environment, the Government of Bangladesh and policy planners in the Water Resource Planning Organization (WARPO). The case study area is located approximately 200 km away from the capital city Dhaka in the sub-districts named Mohanganj, Madan and Khaliajhuri of Netrokona district (Northeast zone of Bangladesh). For geographical location of the case study area see Figure 1 and for an area wise distribution of sample see Table 1. The land area of the three sub-districts covered under the household survey is approximately 800 square kilometers with a total population of 2,22,829 (Population Census 2001). The area generally remains under one to five meters of deep flood water for six months (May to October) of the year (Rahman 1994). Major economic activity of this area is crop cultivation, mainly 'Boro Crop' (one of the moset widely used variety of rice crop which locally known as 'Irri Crop'), during dry season (January-April). Fishery with limited scope is the only secondary occupation of some of the households. The study area is one of the most underdeveloped regions of the country in terms of road transport communication and other modern infrastructural facilities such as, electricity connection, number of safe drinking water options, medical and health services and access to micro-credit.



*Figure 1 Geographical location of the case study area*¹...

District name	Sub-District name	Sample size	
Netrokona	Mohanganj	200	
	Madan	200	
	Khaliajhuri	200	

Table 1Distribution of sample across different districts with different disaster types.

Moreover, the area is also characterised by extreme levels of poverty mainly due to the limited livelihood opportunities other than farming and the cyclical exposure to destruction caused by natural disasters. Crop damage in this region is caused mainly by flash floods during April/May that damage fully/partially standing Boro crop once in every three to five years. The Someshwari, the Kangsha, the Magra, the Dhanu, the Dhala, and

¹ Source: Geographic Information Service (GIS) cell of Local Government Engineering Department (LGED) in Bangladesh, 2006.

the Teorkhali are the main rivers of this region which originat from hilly parts of India. These rivers are subject to sudden and wide variation in water flow as a result of rainfall upstream. The area currently does not have any explicit or implicit mechanism for sharing or spreading the natural disaster risk.

3.2 Survey Set-up and Questionnaire Design

Approximately 120 interviews were conducted in four villages in one union in each subdistrict. The selection of households in each of the villages followed a systematic random sampling method where every fifth household located along the right side of the main village road was interviewed. Only the head of the households were interviewed in this survey. The questionnaire used in this case study was developed based on focus group discussion and three pre-tests with approximately 40 individual household heads in different parts of the study area. The questionnaire design process commenced in June and was completed in August 2006.

600 household heads were interviewed during the final survey from the third week of August through to first week of October 2006 by three trained and experienced interviewers. The interviewers used for the general survey also participated in the pre-tests and were trained during a three day long training session. The questionnaire that was used for the final survey consisted of around 50 questions and was divided into three sections: 1) Socio-demographic respondent characteristics such as age, occupation, educational attainment, family members, sources of income, standard of living and so forth. 2) Type and extent of suffering from annual and incidental natural disaster (e.g. frequency of natural disaster, duration of disaster, inundation level, damage (type and extent), level of preparedness); 3) CV questions. Each interview lasted on average about 30 minutes. A double bounded dichotomous choice contingent valuation (DB-DC CV) format was used to elicit respondents' WTP for a flood insurance. The 'insurance product' was offered to the respondents in the following form:

I would now like to ask you a number of questions related to the possible introduction of a flood insurance scheme in this area. The principle of flood insurance is as follows: you pay a fixed amount of money for one year - an insurance premium - every week. But remember, you will be compensated due to Boro (irri) crop damage if and only if a flood occurs earlier than May 15th. If a flood occurs after May 15, the insurance company does not return you anything. If there is a flood before May 15, and you claim compensation for your Boro (irri) crop damage, a surveyor will come to assess the extent of crop damage. You will be given compensation by the insurance company based on the surveyor's report. The terms and conditions of your insurance scheme are protected by law.

After a detailed description of the hypothetical crop insurance scheme, respondents were asked three WTP questions. First, respondents were asked whether or not they were willing to participate in principle in the proposed crop insurance scheme to reduce the risk of crop damage due to natural disaster. Respondents who said 'no' to the first WTP question were subsequently asked for a reason for not buying flood insurance. Those respondents, who stated income constraints as a reason for not participating in the insurance scheme, were furthermore asked about their preference of paying in-kind and asked to indicate their maximum in-kind WTP in terms of crop.

Part of respondents, who said 'yes' to the first WTP question (WTP in principle question), were followed up with the valuation question asking respondents for a weekly premium ranging between Tk 5 $(US\$ 0.07)^2$ and Tk 50 (US\$ 0.71). A total of six different start bids are used. The bid levels were assigned randomly across respondents to avoid starting point bias (Mitchell & Carson 1989). The weekly premiums were based on a previous large-scale CV survey carried out in March 2005 to test household WTP for a flood protection embankment in one of the study areas (for details see Brouwer et al. 2006) and thorough pre-testing in three pre-tests. The yes/no DC question was followed up by two closed-ended WTP questions, asking participants whether they would be willing to pay a higher or lower amount. Participants who refused to pay a bid amount were asked why they were not willing to pay. Respondents who refer limited cash income or limited financial resources as the main reason for not willing to pay the offered weekly premium were asked whether or not they were willing to pay in-kind. Respondents who agreed to pay in-kind were then asked to indicate their maximum WTP in-kind in openended format.

4. General Sample Characteristics

A summary of socio-economic and demographic variables of sample respondents is presented in Table 2. Of the 600 respondents interviewed, the average household consisted of about six family members. The average age of the respondent was around 44 years. Half of the household heads interviewed during the survey are illiterate. Sample households are located in three kilometre distance from the main rivers of the region. Only half of the households has electricity connection in their dwelling. Water-sealed latrine is the most common type of sanitary facilities that respondents use. Tube-well is one of the most common sources of drinking water for sample households. Leafs and cow dung are the main sources of energy.

90 per cent of the sample households of this area are directly dependent on agricultural income for their livelihood. Farming in the study area is semi-subsistence in nature. Around two thirds of the sample farm units sell half of their total yield in the market (see Figure 2 for details). Around 20 per cent of the farming units are purely subsistence in nature as they retain 100 per cent of their total production for household consumption. Less than five per cent of the farms operate on a fully commercial basis.

A majority of 55 per cent of the farmers own the farm land whereas the remainder of the farmers works on land either as tenants (share cropper) or as day laborers. Cash and in-kind payment system co-exist for land tenure. 25 per cent of the farmers pay in-kind by giving up one third of the total yield to the land owner. The average distance of the cropland from the main rivers is around two kilometers. Average size of the cropland is around two hectares and most of the lands are low lying (remains under six feet of water during the rain season). On average, each farmer produces around 12 metric tons of rice per year (during the dry season of each year). Almost all the respondents indicated that they suffer from crop damage due to flash flooding once every three years. The average crop damage farmers suffered due to the most recent flood (in the year 2004) was 11 metric ton Boro rice per household which is approximately 90 cent of the average crop production per household per year.

 $^{^{2}}$ The exchange used here is 65 taka per US \$.

Variable		Sample average
Household Number		600
Head of the household (%)		100
Respondent's Sex (% of male)		100
Respondents Age (in years)		44
Average yearly income (US\$)		480
Occupational distribution: (%)	Self Employed Farmer	90.3
	Service holder	2.4
	Agricultural Day labourer	3.4
	Others	3.9
Educational Qualification (%)		
	Illiterate	49.9
	Primary school (Class 1-5)	25.2
	High School and Above	24.9
Average family size (no of person)		6.2
Electricity connection (%)		52.3
Source of Fuel (%)		
	Twigs/leafs/straw/cow dung	98.8
Type of Latrine Used (use of sanitary		68.1
latrine in %)		
Drinking water (tube well in %)		98.5
Average size of farmland (in hectare)		2.12
Average Production of Boro		5.52
Paddy/hectare (in Metric Ton)		
Average Damage of Boro		5.50
Paddy/hectare (in Metric Ton)		

Table 2Social, economic and farmland characteristics of the respondents.

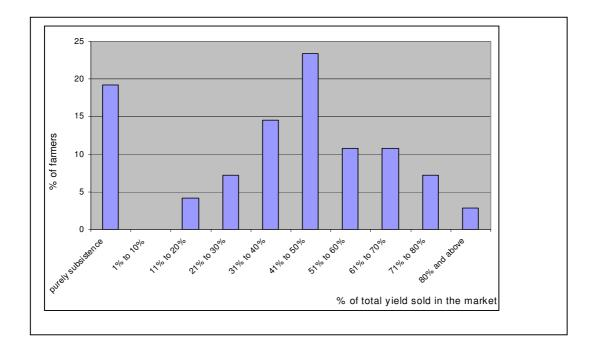


Figure 2 Degree of commercialization in agricultural farming.

5. Results

5.1 Basic WTP Results

A summary of the WTP results is presented in Figure 3. A majority of respondents (87%) replied positively to the first WTP question (WTP in principle question). More than half (54%) of the 87 per cent respondents refused to pay the start bid amount. These respondents were then offered a lower bid in a follow-up WTP question. Around two thirds of those respondents who rejected the first bid, accepted the second (lower) bid value. On the other hand, respondents who accepted the first bid amount were offered a higher bid level in a follow-up WTP question. Around 70 per cent of the respondents who refused to pay the second bid value or both the monetary bid amounts were asked in a follow up question why they were not willing to pay. The most frequently reported reason for rejecting the monetary bid was 'income constraint (82.2%)' followed by reasons like 'I did not like the terms and conditions of the proposed insurance scheme (10.3%)', 'I do not believe that I will actually be compensated for my damage (5%)', and 'I am unable to assess the usefulness of the proposed insurance scheme (2%)'.

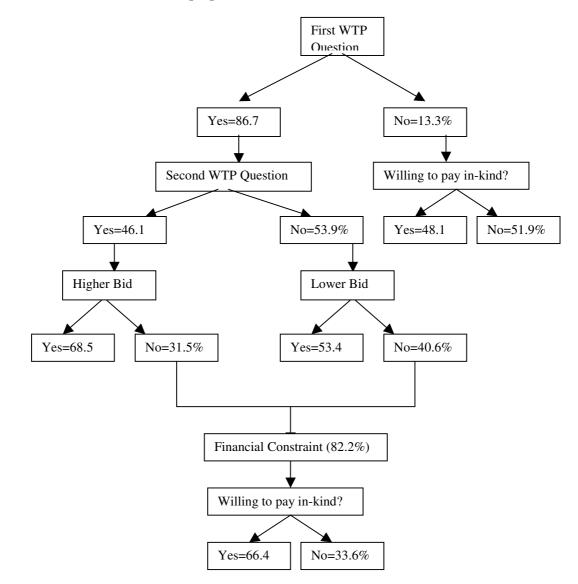


Figure 3 Summary WTP results.

Respondents who refused to pay due to income constraints were furthermore asked whether or not they would be willing to pay a risk premium in-kind by giving up part of their harvest. Half of the respondents who said 'no' to the first WTP question and around two third of the respondents who rejected monetary bid amounts for financial constraints indicated that they would pay risk premium in-kind. These groups of respondents were subsequently asked to indicate their maximum WTP in-kind in terms of a seasonal crop yield in an open ended question.

5.2 Comparison of Monetary and Non-monetary WTP Values

The descriptive statistics of stated in-kind WTP is presented in Table 3. The stated WTP in the form of rice crops (the only agricultural crop of the region) varies from two kg rice crop per year per household to 150 kg rice crop per year with an average WTP of 37 kg rice crop per year which is 0.11 per cent of the average yearly household crop production. Table 4 compares the value of the average in-kind WTP with the in-cash single bounded³ (SB) and double bounded⁴ (DB) WTP estimates. The monetary value of the average estimated in-kind WTP equals to US\$0.13⁵. As expected, the monetary value of average in-kind WTP is substantially lower than the in-cash SB and DB WTP estimates. In-kind WTP is 40 per cent of the SB WTP and 30 per cent of the DB WTP estimate. The important point to observe here is the differences (or closeness) in standard error (SE) in different WTP estimates. Among the three different WTP estimates, the SB WTP estimate has the highest SE compared to SE of DB WTP and in-kind WTP. As a consequence of high SE, SB WTP estimate varies within a high confidence interval than DB WTP and in-kind WTP. Therefore, in-kind WTP performs better than SB estimate in terms of achieving lower SE.

The monetary value of the stated in-kind WTP by each respondent is compared with the monetary bid they were offered in the bidding game in order to test the consistency of the responses. Figure 4 presents a comparison among monetary bids (both start bid and follow up bid) offered to the respondents and the market value of maximum in-kind WTP that the respondents offered. In 96 per cent of the cases, the market value of the stated in-kind WTP lies significantly below both the start bid and follow-up bid. The mean differences between start bid, last bid and maximum in-kind WTP turned out to be statistically significant in less than one per cent level (see Table 5 for details test result).

 $\Pr[y_{i=1}] = \frac{e^{\beta x}}{1 + e^{\beta x}}$

³ Logistic probability or logit model is used to estimate the SB WTP in the form (e.g. Langford & Bateman 1993):

where $Pr[y_i=1]$ is the probability that a respondent says 'yes' to a specific bid amount. Beta (β) is a vector of variable parameters to be estimated, while x is the corresponding vector of explanatory variables.

⁴ Interval regression model (in Gauss) using the Maximum Likelihood (ML) method has been applied to estimate DB WTP (e.g. Hanemann et al., 1991, Alberini, 1995). Mean WTP values for DB CV responses are derived from a simple model where bid intervals are regressed on the starting bid (e.g. Hanemann & Kanninen, 1999), following the conventional procedures for binary WTP response data (Hanemann, 1984). Standard errors of the Turnbull WTP values are calculated based on bootstrap procedures (e.g. Efron and Tibshirani, 1993).

⁵ This value is obtained by multiplying the arithmetic average of stated in-kind WTP with the market price of rice crop. Market value of crop per mond (=appx 37 kg rice) was equivalent to Tk 400 (US\$ 6.1) during the survey.

	Ν	Minimum	Maximum	Mean	Trimmed	Std. Devia-
					mean	tion
WTP	101	2.00	150.40	37.60	35.32	24.76
(kg rice crop						
per year per						
household)						

Table 3Descriptive statistics of the household's WTP in-kind (kg of rice crop per
household per year).

Table 4Average WTP results.

	Single Bounded Model	Double Bounded Model	Monetary Value of in-kind WTP
Mean WTP (US\$/Week)	0.33	0.42	0.13
Standard Error	0.10	0.02	0.08
95% Conf. Intervals	0.28 - 0.51	0.38 - 0.44	0.11 - 0.14
Ν	516	516	139

Table 5Paired samples test results for mean difference between start bid-monetary
value of WTP in-kind and last bid- monetary value of WTP in-kind.

	Mean difference	SD	t value (2-tailed sig.)
Start Bid (per week) and monetary value of WTP in-kind per week	31.60	11.31	24.51 (p<0.001)
Last bid (per week) and monetary value of WTP in-kind per week	21.80	11.03	17.34 (p<0.001)

5.3 Test of Validity of Stated in-kind Payment Amounts

A multiple linear regression model is used to check the reliability and construct validity of the WTP estimates as a dependent variable (n=139). The statistical model (equation 2) explained in Section-2 was estimated using SPSS-13. In view of the fact that there exists a significant high positive correlation between crop production and crop damage (r=0.973; p<0.01), the variable CROP_DAM was excluded from equation 2. In order to test the hypothesis that the variation in stated in-kind WTP is positively correlated with the flood damage incurred by the farmers, a correlation test has been carried out. As expected, a statistically significant positive relationship (r=0.194; p<0.023) is found between crop damage and stated in-kind WTP, implying that farmers suffering more crop damage as a result of flooding are willing to pay (in-kind) more to share the risk of damage by buying insurance.

The results from the linear regression on stated absolute in-kind WTP values are summarised in Table 6. The R^2 value in the estimated regression model achieves the prescribed threshold value of 0.15. The F test result is statistically significant which implies that at least one of the coefficients of the explanatory variables is statistically different from zero. The coefficients of the independent variables have theoretically expected sign although not all of them are statistically significant.

Although not statistically significant, the variable DISTANCE_R (distance of farm land from the main river) has a theoretically expected sign. This implies that the further away the farm land is located from the main river, the lower the farmer's in-kind WTP for risk sharing. The negative coefficient of the explanatory variable HEIGHT (the height of the

farmland), as expected, has a negative sign which indicates owners of low farm land are willing to pay more to share crop damage risk. The variable HEIGHT is statistically significant at less than one percent level and has the highest marginal effect among all the risk exposure indicators. The coefficient of the variable R_PERIOD is significant at less than ten percent level and has theoretically expected sign. This implies that larger return period of natural disaster (lower frequency of disaster event within a given time period) decreases farmer's WTP for risk sharing.

	1 /	1	-			
Explanatory variables		Mar- ginal	Stan- dard Er-	P-value	Effect	
		effects	ror		Predicted	Empiri-
						cal
Constant		61.343	13.831	0.000		
	sure Indicators	011010	101001	01000		
DISTAN	Distance of Farmland	-0.740	1.075	0.492	-	-
CE_R	from river (in km)					
_						
HEIGHT	Height of Farm Land	-11.391	2.927	0.000	-	-
	(high=4, medium high=3,					
	medium=2, low=1, very					
	low=0)					
R_PERI	Return period of flood	3.082	1.807	0.090		
OD						
U	haracteristics					
COMM	Degree of Commerciali-	22.535	7.350	0.002	+	+
	sation (sale/production)					
CROP_P	Production of Crop	0.150	0.187	0.421	+	+
ROD						
Implicit Insurance						
OTHER_	e	-7.298	4.022	0.071	-	-
INC	culture					
Model Statistics						
R squared		0.190				
Adj R Squared		0.153				
F		5.163 (P-	<0.000)			
Ν		139				

Table 6Estimated linear WTP models [stated WTP in-kind (amount of crops per
household per week) as dependent variable].

As expected, CROP_PROD (the annual production of crop) has a positive sign indicating a positive relationship with WTP. In view of the semi subsistence farming structure of the current case study, amount of agricultural crop production is presumed to explain farmers' ability to pay in a better way than monetary income. The value of the coefficient is not statistically significant at less than ten percent level and also the marginal effect of CROP_PROD on stated WTP is low. The coefficient of the variable 'COMM' (degree of commercialization=sale/production) has the highest explanatory power. The positive sign of the variable 'COMM' indicates higher the degree of commercialization of a farming unit in terms of amount of output sold in the market compared to total production, the higher is the WTP for risk sharing. Finally, the coefficient of the variable 'OTHER_INC, as expected, turns out to be negative indicating that households that have

14

sources of income other than agriculture are willing to pay less to buy flood (crop) insurance.

The implication that follows from the results of the regression model is that the in-kind WTP responses obtained through the CV survey are reliable and meets a sufficient degree of validity. More than 15 per cent of the variation in in-kind WTP is explained by the theoretically expected independent variables included in the model. Furthermore, the coefficients of the independent variables have theoretically expected sign. The findings of the linear regression model of the current study are consistent with the empirical evidence on in-cash WTP and flood risk exposure. An implicit insurance scheme in the form of a flood protection embankment was tested in one of the previous case studies carried out in one of the severely flood prone areas in Bangladesh (Brouwer et al., 2006). The study demonstrated that WTP (in cash) varies significantly with different levels of exogenous flood risk exposure level (measured through the distance people live from the river and the level of inundation inside the house during the rainy season), household income and the disutility from flood risks (measured through higher or lower flood damage costs and risk aversion measured through people's attitude to flood protection).

Furthermore, empirical evidence in the catastrophe insurance literature are also highly consistent with the findings illustrated by the current study. Genderton et al. (2000) in an experimental study examining determinants of demand for catastrophe insurance scheme show that respondent's preference for buying catastrophe insurance scheme significantly and consistently vary with level of wealth, exposure level to disaster incidence, experience with natural disaster and cost of insurance scheme. Browne and Hoyt (2000) present an empirical evidence of catastrophe insurance demand in USA over a period of ten years. Their study indicates that catastrophe insurance demand is highly correlated with individual's income, price of insurance and flood losses.

6. Conclusion

The paper presents an empirical analysis of in-kind WTP responses collected through a CV study in an underdeveloped, semi-subsistence, flood prone region in Bangladesh. In the context of the growing debate and increasing practice of non-monetary WTP measures in CVM, the current study presents simple test of reliability and construct validity of non-monetary WTP responses using data and conventional indicators from a large-scale survey of households in rural Bangladesh. Although a number of CV studies have been carried out in developing countries using purely non-monetary and/or a combination of monetary and non-monetary WTP measures, such an explicit testing of reliability and construct validity of non-monetary WTP measures.

The in-kind WTP data express farmers' preferences to buy flood insurance by paying a risk premium in the form of seasonal rice crop. The average estimated in-kind WTP equals to 0.11 per cent of the average yearly household crop production and lies below the in-cash WTP estimates obtained through SB and DB method. The in-kind WTP values successfully passed the test for construct validity and reliability based on the suggested criteria. Results of the estimated linear regression model indicate that more than 15 per cent of the variation in stated WTP is explained by the variation in theoretically expected explanatory variables. Moreover, the coefficients of the independent variables in the estimated linear regression model have the theoretically expected sign. Results of the estimated regression model are highly consistent with existing empirical and experimental evidences available in CV literature as well as the literature on catastrophe insurance demand. The implication of the study is that in-kind WTP responses are reliable and theoretically valid. Therefore, the in-kind mode of payment can be used to measure

value of non-market goods and services in a situation where cash payment based methods are not fully appropriate. Especially in a semi-subsistence economic setting, in-kind WTP mode may help to enhance efficiency of contingent valuation exercise by obtaining lower bound of WTP for zero bidders, that is, providing the researcher a reliable value of accrued benefit which is different than zero.

The current study, furthermore, attempts to investigate the link between agricultural risk and farmers' WTP to avoid catastrophe risk in a low income, agri-based economy. Although application of CV to measure change in risk by using monetary estimate is very common now-a-days, farmers' WTP to share agricultural risk in a semi-subsistence economy using combination of monetary and non-monetary mode of payment is fairly uncommon in CV literature. The results of the study provide some important policy implications for prospect of setting up a potential crop (flood) insurance market in Bangladesh. First, the result of the study indicates that there exists a high and positive demand for crop insurance in the case study area. Second, one quarter of the potential crop insurance buyers is constrained by insufficient money income to participate in the proposed insurance program. Third, the estimated WTP (expected premium) is significantly low compared to the average crop damage (0.12%). Therefore, potential of a crop insurance market in Bangladesh as an important alternative poverty alleviation and natural disaster mitigation strategy does not seem very prosperous. Nevertheless, the study provides useful information in the form of maximum WTP for crop insurance both in monetary and non-monetary terms. Using this information, a more practical financial viability study can be carried out to better understand the gap between expected risk premium paid by the insured and expected indemnity payment paid by the insurer. Such an extensive test of financial viability was beyond the scope of the current study.

Finally, the current study opens up an important area for future research in the field of CVM. The suitability of dual payment mode options in CVM can further be explored through more structured research in this domain. For instance, designing CVM in the form of dual payment mode by allowing the respondents to chose between monetary and non-monetary payment option would provide more information about socio-economic characteristics of the group who prefer in-kind payment and why.

References

- Adger, W.N. (1999). Social vulnerability to climate change and extremes in coastal Vietnam. *World Development*, 27(2), 249–69.
- Aguilar, M. & Sterner, T. (1995). WTP for improved communal water services Studies in Environmental Economics and Development. 1995:8, Environmental Economics Unit, Department of Economics, Göteborg University.
- Ahmed, J., Goldarb, B. & Misrac, S. (2004). Value of arsenic-free drinking water to rural households in Bangladesh. *Journal of Environmental Management*, 74, 173–185.
- Alberini, A. (1995). Efficiency vs bias of willingness to pay estimates: bivariate and interval-data models. *Journal of Environmental Economics and Management*, 29, 169-180.
- Arrow, K.J., Solow, R., Portney, P.R., Leamer, E.E., Radner, R. & Schuman, E.H. (1993) Report of the NOAA Panel on Contingent Valuation. *Federal Register*, 58(10), 4602-4614.
- Bangladesh Bureau of Statistics (BBS), (2001). *Population Census 2001 Preliminary Report*. Government of Bangladesh, Dhaka.
- Bateman, I.J., I.H. Langford & Rasbash, J. (1999). Elicitation effects in contingent valuation studies. In: Bateman, IJ, KG Willis, (Eds), Valuing Environmental Preferences: Theory and Practice of the Contingent Valuation Method in the US, EU, and Developing Countries. Oxford University Press, 511-539.

- Bateman, I.J. & Turner, R.K. (1992). Evaluation of the environment: the contingent valuation method. CSERGE Working paper GEC 92-18, University of East Anglia and University College London.
- Brouwer, R., Akter, S., Brander, L. & Haque, A.K.E. (2006). *Economic valuation of flood risk exposure and flood control in a severely flood prone developing country*. PREM Working Paper 06-02.
- Brouwer, R., Akter, S., Brander, L. & Haque, A.K.E. (2007). Socio-economic vulnerability and adaptation to environmental risk: a case study of climate change and flooding in Bangladesh. *Risk Analysis*, *27*(2), 313-326.
- Browne, M.J. & Hoyt, R.E. (2000). The demand for flood insurance: empirical evidence. Journal of *Risk and Uncertainty*, 20(3) 291-306.
- Dismukes, R. & Glauber, J. (2005). *Why hasn't crop insurance eliminated disaster assistance?*, Amber Waves, United States Department of Agriculture (USDA), 3(3) Url: http://www.ers.usda.gov/AmberWaves/June05/pdf/FeatureCropInsuranceJune05.pdf
- Efron, B. & Tibshirani, R.J. (1993). An Introduction to the Bootstrap. Chapman and Hall, New York.
- Emerton, L. (1998). *Economic Tools for Valuing Wetlands in Eastern Africa*. IUCN The World Conservation Union, Eastern Africa Regional Office.
- Freeman III A.M. (1993). The Measurement of Environmental and Resource Values: Theory and Method Resources for the Future Washington DC.
- Ganderton, P.T., Brookshire, D.S., McKee, M., Stewart, S. & Thurstan, H. (2000). Buying insurance for disaster-type risks: experimental evidence. *Journal of Risk and Uncertainty*, 20(3): 271-289.
- Griffin, C.C., Briscoe, J., Singh, B., Ramasubban, R., & Bhatia, R. (1995). Contingent valuation and actual behaviour: predicting connections to new water systems in the state of Kerala, India. *The World Bank Economic Review* 9(3,: 373–95.
- Hanemann, W.M. (1984). Welfare evaluations in contingent valuation experiments with discrete responses. *American Journal of Agricultural Economics*, 66, 332-341.
- Hanemann, W. M., Loomis, J.B.& Kanninen, B. (1991). Statistical efficiency of double bounded dichotomous choice contingent valuation. *American Journal of Agricultural Economics*, 73, 1255-1263.
- Hanemann, W.M. & Kanninen, B. (1999). The statistical analysis of discrete-response CV data. In: IJ, Bateman, KG Willis (Eds) Valuing Environmental Preferences: Theory and Practice of the Contingent Valuation Method in the US, EU, and Developing Countries. Oxford University Press, 302-441.
- Kealy, M.J., Montgomery, M. & Dovidio, J.F. (1990). Reliability and predictive validity of contingent values: does the nature of the good matter? *Journal of Environmental Economics and Management*, 19, 244–263.
- Köhlin, G. (2001). Contingent valuation in project planning and evaluation: the case of social forestry in Orissa, India *Environment and Development Economics*, *6*, 237–258.
- Langford, I.H. & Bateman, I.J. (1993). Welfare measures for contingent valuation studies: estimation and reliability. GEC Working Paper 93-04, Centre for Social and Economic Research on the Global Environment (CSERGE), University of East Anglia and University College London.
- Lynam, T.J.P., Campbell, B.M. & Vermeulen, S.J. (1994). Contingent valuation of multipurpose tree resource in the smallholder farming sector, Zimbabwe. Studies in Environmental Economics and Development, 1994: 8, Environmental Economics Unit, Department of Economics, Göteborg University.

- Maharana, I., Rai, S.C. & Sharma, E. (2000). Environmental economics of the Khangchendzonga National Park in the Sikkim Himalaya, *India GeoJournal*, *50*, 329–337.
- Mekonnen, A. (2000). Valuation of community forestry in Ethiopia: a contingent valuation study of rural household. *Environment and Development Economics*, *5*, 289–308.
- Mitchell, R.C. & Carson, R.T. (1989). Using Surveys to Value Public Goods: The Contingent Valuation Method Resources for the Future. Washington DC.
- Mosher, A. T. (1970). The development of subsistence farmers: a preliminary review. In: Wharton, C.R. (Ed) *Subsistence Agriculture: Concepts and Scope*. Aldine, Chicago.
- Rahman, M.M. (1994). Evaluation of small scale water resources development in Bangladesh: a case study of an embankment project in the haor area. Project Report, Irrigation Engineering and Management Program, School of Civil Engineering, Asian Institute of Technology (AIT) (Unpublished).
- Roberts, R. A. J. (2005). *Insurance of crops in developing countries*. FAO Agricultural Service Bulletin, Food and Agricultural Organization of the United Nations, Rome.
- Shyamsundar, P. & Kramer, R. (1996). Tropical forest protection: an empirical analysis of the costs borne by local people. *Journal of Environmental Economics and Management*, 31, 129–44.
- Smith, K.V. (1993). Nonmarket valuation of environmental resources: an interpretative appraisal. *Land Economics*, 69, 1–26
- Todaro, M. P. (1995). Economic Development, 5th edition. Longman, New York.
- Wasike, W.S.K. & Hanley, N. D. (1998). The pricing of domestic water services in developing countries: a contingent valuation application to Kenya. *International Journal of Water Resources Development*, 14(1), 41-54.
- Whittington, D., Briscoe, J., Mu, X. & Barron, W. (1990). Estimating the willingness to pay for water services in developing countries: A case study of the use of contingent valuation surveys in southern Haiti. *Economic Development and Cultural Change* 38(2), 293–311.
- William, M., Fonta, H. & Eme, I. (2005). The application of contingent valuation method to community-led financing schemes: evidence from rural Cameroon. *The Journal of Developing Areas*, 39(1), 109-112.